

Register a Rugby Fan ID, and enjoy the best rugby in the world.

The Rugby Fan ID is a new service to help those who are looking to enjoy supporting rugby, as well as those who are interested in the sport.



# Setting Sail Towards the Future

Kamaishi Unosumai Memorial Stadium KICK OFF Decralation

I love Kamaishi

Because of its rich nature, surrounded by mountains and the sea.

I love Kamaishi

Because of its air, its people and their hearts, beautiful and warm.

I love rugby.

Because, in my 2nd year of junior high, I watched my first game at the 2015 Rugby World Cup in England.

I was overwhelmed with emotion by the power and atmosphere inside the stadium.

I love ruaby

Because after the game, I was struck by the sight of fans from both sides shaking hands and helping each other clean up the rubbish.

March 11, 7 years ago

I was in 3rd grade elementary school, in the middle of maths class.

I put on warm clothes and ran up to the fifth floor.

There was a landslide, so we ran to an even higher place.

If I had looked back, I might have seen the tsunami as it swallowed Unosumai. But I rushed forward, thinking "I just have to run".

We rode in the back of a truck that happened to pass by, and evacuated to the town gymnasium.

Standing in one line to receive one rice cracker, divided between two. One glass

I can't really recall how I felt at the time.

I do remember how it felt eating that first rice ball several days later happy to be alive

2019

The international championship of the sport that I love, will be held in the town that I love.

The stadium is complete.

And Kamaishi will be connected to the rest of the world.

Now I want to show thanks to everyone across Japan, and across the world, who supported us all in Kamaishi at that time.

This stadium was built on the place where my elementary school once stood.

The place where the junior high school I was meant to go to once stood.

An important place where I will be reunited with my friends after our long separation.

Today is the day when this stadium, filled with all these emotions, is born. On this day, I want to say thank you to everyone in japan who loves Kamaishi, and everyone in the world who loves rugby.

Thank you to everyone in the world for your support.

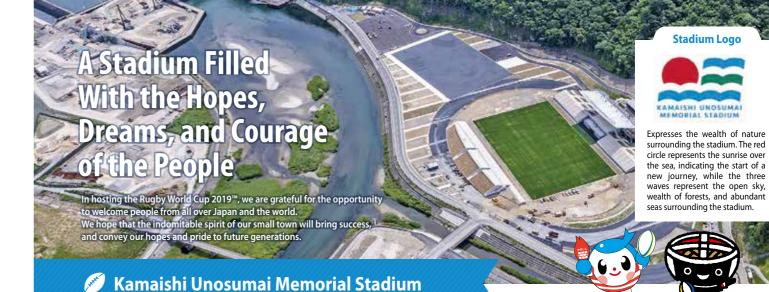
We have recovered and will move onwards from the earthquake.

We are looking forward to seeing you in Kamaishi next year.

This stadium carries our gratitude, and will set sail towards the future today. 19th August, 2018

Rui Horaguchi 2nd Grade, Kamaishi High School







## Spreading Our Wings and Embarking on a New Journey After the Earthquake

The enormous roof of the main stand was modeled after bird feathers and the ship sails. This represents a new start focused on recovery, spreading our wings and embarking on a new journey after the earthquake.



#### A Stadium Surrounded By Lush Nature

Utilizing trees damaged during the Osaki Peninsula forest fire in Kamaishi in May of 2017; around 5,000 wooden seats, 108 benches, 5 restrooms, and sunblinds have been installed, welcoming visitors from around the world among Kamaishi's abundant nature.



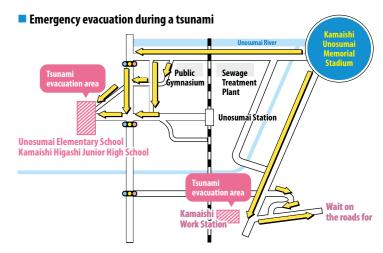
#### **Providing Ideal Ground Conditions**

By adopting a hybrid turf that helps improve ground soil (the first in Japan) with excellent durability, shock absorption, and maintainability, we can provide ground conditions required for world-class performance.



#### A Place Symbolizing Disaster Preparedness

The behavior during evacuation of the children and students of Unosumai Elementary School & Kamaishi Higashi Junior High School, in which they held hands and helped each other escape from the tsunami during the 2011 Great East Japan Earthquake, has been reported all around the world. Built on the site of this elementary/junior high school, Kamaishi Unosumai Memorial Stadium conveys our memories of the earthquake as well as our wisdom regarding disaster preparedness, while sharing the concepts behind disaster preparedness in the city of Kamaishi.



Learning from the Great East Japan Earthquake, we've set two locations as tsunami evacuation sites from the stadium, Unosumai Elementary & Kamaishi Higashi Junior High School and Kamaishi Work Station, and will promptly evacuate spectators should a tsunami warning or higher be announced.

#### **Table of Contents**

etting Sail Towards the Future	2	Going around World Heritage Sites of Iwate	16
amaishi Unosumai Memorial Stadium	3	Michinoku Shiokaze Trail & Sanriku Geopark	18
WC 2019, Held in Kamaishi, Iwate	4	Hot Spring Tour in Iwate	20
econstruction following the Great East Japan	1	Iwate Dining	22
arthquake and Tsunami	6	Traditional Crafts of Iwate	24
isaster Memorial Facilities in Iwate	8	Iwate, the Prefecture of Rugby	25
amaishi Town Walk	10	Access Guide	26
amaishi Map	12	Just a Hop, Skip, and a Jump Away From Iwate	! 27
ourist Attractions of Iwate	14		

#### **Terms of Use**

\*Information listed in this guidebook is as of June 30, 2020. Product information, fees, and various information such as closing and opening hours for sightseeing facilities and shops as well as event dates are subject to change. Please check before your departure. \*Photos are for illustration purposes only. Images may differ from reality. Furthermore, locations, scale, and travel times listed on the map are guidelines only. \*Telephone numbers are for inquiry at facilities and may differ from the local number. Looking them up in your car navigation system may show the wrong location. Also, please be aware that we are not responsible for any problems or damages arising from content published in this guidebook. \*We do not accept applications for any tours listed in this guidebook. Please contact the business directly or use a travel agency.

Published by: Kamaishi, Iwate Rugby Memorial Event Committee

10-1 Uchimaru, Morioka, Iwate 020-8570 (TEL: 019-629-6798, FAX: 019-629-6792, Email: AK0005@pref.iwate.jp)

# Rugby World Cup 2019™ Held in Kamaishi, lwate





#### 3120 Days Since 3.11 – We've Reached the World Cup

3120 days since the 3.11 Disaster. On September 25, the Fiji vs Uruguay match was held in Kamaishi, the first and only 2019 Rugby World Cup host city that was heavily afflicted by the Earthquake and Tsunami disaster. Here, in the "Town of Rugby", the stage was set at the Kamaishi Unosumai Memorial Stadium, built on a former site of a deconstructed school that was severely damaged by the tsunami. 14,025 seats at the stadium were filled in as all those involved (including local residents) in hosting the Kamaishi match oversaw the game with overwhelm-

A "performance" was held at the spectator stand prior to the game that felt fitting to represent the stadium as a symbol of reconstruction. Middle school students graciously waved the tairvo-bata (fisher's) flag called the "Furaiki (lit. flag to call upon fortune)", and approximately 2,200 students from 14 schools in Kamaishi sang a choir song "Arigato no Tegami (Thank you from Kamaishi)" to express their gratification towards reconstruction support. Moments before the kick off, all players and spectators offered their moment of silence and tribute to the lives lost in

Excitement ran amongst the spectators with each outstanding play. Dedicated fans from overseas shouted their support for their national team. There were aggressive tackles, and also splendid treads. All were completely captivated by the intense match that was displayed on the beautiful grassy field. A warm round of applause echoed throughout the stadium when the no side whistle was blown. It was an absolute pleasure to be able to watch the game

# Kamaishi and the World – A Bond Formed Through Rugby on September 25



# **Venue: Kamaishi Unosumai Memorial Stadium**



Oct 13, Namibia Canceled Canada





02.

#### "We'll be back someday" A flutter of the tairyo-bata flag

Originally scheduled for October 13, the Namibia vs Canada match was canceled due to the impact of The canceled match meant the end of the Kamaish . deeply affected by the Great East Japan Earthquake

(fisher's) flags fluttered around the stadium. "We can't Welsh man who currently resides in Nagoya City. A 60-year old man from Aoba district in Sendai nity strength of Kamaishi. It's a shame that the match was canceled, but I think this Rugby World Cup shared amongst the two teams from Namibia and Canada, who were looking forward to obtaining their Canadian team, Gareth Rees (Age 52). The Namibian City. "We wanted to provide moral support to the visited Miyako Station to interact with the children

cancelling the match, which was to prioritize the safety of not only the spectators but all those highly regrettable, but it was also the most appropri ate decision." He expressed hope that people will provide support to the (typhoon) affected regions through the World Cup in Japan.







# **Reconstruction following** the Great East Japan Earthquake and Tsunami

**Outlook on the Great East Japan Earthquake** and Tsunami

(from the Iwate Prefecture Disaster Response Headquarters)

#### **Damage in Iwate Prefecture**

Trace Height / Death Toll / Missing / Homes Destroyed (as of June 30, 2020)

—— Inland ———	— Prefecture Total —
eath Toll	Death Toll <b>5,14</b> 3
ssing <b>5</b>	Missing1,112
omes Destroyed1,846	Homes Destroyed 26,079

Hirono	Homes Destroyed26 Trace HeightHirono/Kuji North Coast 12.0 meters
Kuji	Death Toll3 / Missing2 / Homes Destroyed278 Trace HeightKuji Bay 13.7 meters
Noda	Death Toll39 / Homes Destroyed479 Trace HeightNoda Bay 21.4 meters
Fudai	Missing <b>1</b> Trace Height Fudai Coast 18.4 meters
Tanohata	Death Toll17 / Missing15 / Homes Destroyed270 Trace HeightTanohata Coast 23.0 meters
lwaizumi	Death Toll10 / Homes Destroyed200 Trace Heightlwaizumi Coast 20.2 meters
Miyako	Death Toll475 / Missing94 / Homes Destroyed4,005 Trace HeightOmoe Coast 21.8 meters
Yamada	Death Toll <b>687</b> / Missing <b>145</b> / Homes Destroyed <b>3,167</b> Trace HeightFunakoshi Bay 19.0 meters
Otsuchi	Death Toll <b>856</b> / Missing <b>417</b> / Homes Destroyed <b>4,167</b> Trace HeightOtsuchi Bay 15.1m
Kamaishi	Death Toll994 / Missing152 / Homes Destroyed3,656 Trace HeightRyoishi Bay 22.6m
Ofunato	Death Toll422 / Missing79 / Homes Destroyed3,938 Trace HeightRyori Bay 23.8m
Rikuzentakata	Death Toll1,606 / Missing202 / Homes Destroyed4,047 Trace HeightHirota Bay 18.3m

## Thank you for all of your support from all over Japan and the World!

We really appreciate your support from all over the world





#### Support from the JSDF (JSDF: Japan Self-Defense Force)

Supported in various fields of activities for 138 days

In the Great East Japan Earthquake and Tsunami, the JSDF was dispatched on an unprecedented scale of 107,000 officials. It was the first time the three self-defense forces - ground, sea, and air, have been called to operate together on an integrated mission aside from training.

In addition to rescue of victims and search for missing people, the JSDF conducted various activities including the removal of rubble, transportation of relief supplies, water supply and feeding, and "counseling sessions" by female personnel.





#### 226 Police Officers from around the Nation Specially Dispatched to Iwate Prefecture

For Security and Safety of the Affected Area

From the FY 2011 to FY 2016, total 226 police officers from 16 prefectures have been dispatched on a special mission to Iwate prefecture in order to protect the safety and security of the affected area. The duties included patrols of temporary housing, traffic safety, and crime control.

In addition, Ofunato, Kamaishi, and Miyako police stations conducted crime prevention education through superhero skits for children and infants in the coastal area.





Activities of rescue teams from across the nation and the local fire brigades

2,279 groups were sent in response to Iwate Prefecture's request for the dispatch of emergency fire rescue teams, a total of 7,633 personnel. So much support was provided by the fire brigades from other prefectures, including Nagoya City Fire Bureau taking command of the entire firefighting operation in the prefecture.

In addition, while many local firefighters were also victims themselves, they supported the rescue of other residents, operation of the shelters, and searches for missing people. Over 1,400 members from local fire departments participated in the support activities.





#### Dispatching staff to affected municipalities

More than 4,700 personnel secured from municipalities, etc. from all over Japan

The earthquake caused death of 108 employees across five coastal municipalities. Under such circumstances, Nagoya city offered to dispatch some employees to Rikuzentakata City at the end of March, immediately after the disaster, followed by offers from other parts of the prefecture and around the nation. As a result, we were able to secure 171 people in the FY 2011, over 4.700 staff by the end of March in 2020. We still request local governments around Japan for cooperation.





#### **Dispatch of Medical Teams**

Doctors all over Japan offer medical support to the affected areas

Immediately after the earthquake, DMAT (Disaster Medical Assistance Team) arrived upon request of the national government, and 128 teams from 29 prefectures worked on triage, first aid, and supported local hospitals.

In addition, with the "Emergency Local Medical Support Office" set up at Iwate Medical University soon after the disaster acting as the contact point, 88 teams, totaling 4,463 doctors, had been dispatched from outside the prefecture by the end of December

Furthermore, two prefectural hospitals were supported by Japan Medical Association Team (JMAT) lwate branch, from the inland area to the coastal area where most people were affected.





#### **Support from Overseas**

**Gratitude for the Connection** 

At the affected areas, the US army and the SDF conducted "Operation Tomodachi", as well as rescue teams from other countries including the US, UK, and

In addition, emergency supplies were sent from many countries immediately after the disaster, and donations from around the world were used to restore Sanriku Railway and to repair and develop facilities including nurseries, after school care facilities, and halls in the affected area.

#### **Iwate Manabi No** Kibou Kikin

(Iwate Hope for Education Fund)

The "Iwate Manabi No Kibou Kikin (Iwate Hope for Education Fund)" fund was established in June 2011 to support the lives and learning of children who suffered during the Great East Japan Earthquake and Tsunami. Even now, more than 8 years since the earthquake and tsunami, we continue to receive so many contributions both domestically and internationally. Your support is gives hope and a future to the children.

#### A Thank You Message



Senior at Kamaishi High Schoo Yui Ueta

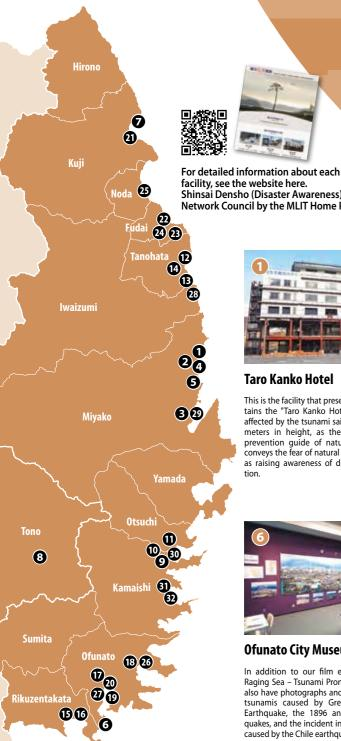
I've been working hard every day, trying to achieve my goal. My goal at the moment is to go abroad for volunteer work. The great earthquake happened when I was in 3rd grade. I spent days feeling uneasy at the shelter, where I couldn't really figure out what was going on. Under these circumstances, it was the volunteers that gave me energy. Some of them came from abroad to support us, and I was very encouraged by their warm and happy smiles. This got me interested in volunteer work. Like the people who helped me through this, I want to be involved in activities for children around the world to make them smile.

Now, I am committed to studying and extracurricular activities, which is quite fulfilling. I'm also actively challenging myself on what I want to do. I've had so much fun in every activity I've pursued a short-term study abroad program to Australia, student council activities, and volunteer activities, to name a few. Interacting with people with different values and professions made me discover new ways of looking at things and new perspectives. I would like to continue challenging myself to do many different things, to make my high school life as fulfilling as possible.

I am able to live doing what I want to do, thanks to all of your contributions. I want to continue living with ambition, and make every effort to achieve my goals. Thank you very much for all of your support.

(\*Information contained is as of 2019.

For more details, go to lwate Prefecture website | Iwate Manabi No Kibou Kikin | Search https://www.pref.iwate.jp/shinsaifukkou/shien/link/1002711/index.html





# **Disaster Memorial** Facilities in Iwate

"Disaster Memorial Facilities" refers to facilities that will pass on the facts and lessons learned from the Great East Japan Earthquake, which fall under any of the following criteria.

- 1) Those in which we can see the lessons learned from
- 2) Those that contribute to disaster prevention in case
- 3) Those that show the fear of disaster or the awe of the
- 4) Those with historical or academic value in terms of studying the disaster
- disaster or the lessons that we need to pass on)



Although Taro had a seawall of 2,433

meters in length and 10 meters in height,

the tsunami that followed the Great East

Japan Earthquake poured over the seawall,

causing enormous damage to the town of

Taro.The seawall was partially destroyed

but has been restored to its former state

with the aim of contributing to disaster

prevention by teaching the future generations about the severe effects of a tsunam

# Shinsai Memorial Park

Nakanohama

Once a campsite, until suffering damage from a tsunami more than 15 meters tall. caused by the Great East Japan Earthquake, the remains have been remade as a park. The remnants in this park convey the power of nature and preserve the memories of the earthquake.



#### Inochi wo Tsunagu Miraikan

This facility promotes learning about disaster prevention by showcasing the events and lessons learned from the Great East Japan Earthquake. Its target audience is the children who will be responsible for the next generation. We also provide disaster prevention learning experience programs for visitors from outside the city





#### Taro Kanko Hotel

This is the facility that preserves and main-It is a facility where the tourist information tains the "Taro Kanko Hotel", which was center which was completely destroyed by affected by the tsunami said to exceed 17 the tsunami was restored and relocated meters in height, as the remnant and as the new tourist information center of prevention guide of natural disaster. It Michi no Eki Taro. Visitors can see disasconveys the fear of natural disaster as well ter-related footage and take part in a 'learn as raising awareness of disaster prevenabout disaster prevention' guided tour in the Taro district, an area that has become a center for disaster prevention education.




#### Mivako Civic Exchange Centre **Disaster Prevention Plaza**

It is a section organized in the Miyako Civic Exchange Center for the purpose of conveving experience of the Great East Japan Earthquake and to aim for education and learning of disaster prevention. This facility aims to raise visitors' awareness of natural disasters and disaster prevention through videos, models and quizzes.



#### 3.11 Great East Japan Earthquake Tono City Koho Shien Shiryokan (Tono Logistical Support Archive)

These records show how the public and private sectors in Tono City worked together to support the coastal areas affected by the Great East Japan Earthquake. The exhibition is open to the public so that Tono City residents "do not forget, and do not let the next generation forget



#### Kamaishi Inori no Park

This facility was created to honor and pay tribute to the victims of the Great East Japan Earthquake and Tsunami, while passing on the memories and lessons of the earthquake to future generations. Its basic philosophy is "to commemorate the victims of the tsunami and protect the lives of the future generations".



#### Shimanokoshi Fureai Park

the former Shimanokoshi station building which was swept away by the tsunami following the Great East Japan Earthquake The Kenji Miyazawa poetry monument which endured the tsunami has been left untouched since the disaster, conveying the threating power of the tsunami.



#### Raga Fureai Park

learned from tsunami



#### **Ofunato City Museum**

In addition to our film exhibit of "The Raging Sea - Tsunami Prone Ofunato", we also have photographs and records of the tsunamis caused by Great East Japan Earthquake, the 1896 and 1933 earthquakes, and the incident in 1960 (tsunami caused by the Chile earthquake).



## Moguranpia

Using videos, panels, smartphones and tablets, this museum shows us the circumstances at the time of the disaster, and how the reconstruction and restoration of the city progressed.

#### Otsuchi Cultural Exchange Center **Oshatchi**

In addition to an exhibition on the town, surrounding nature, and the reconstruction process (including the earthquake), you may also watch a guidance video (18-minutes long) that summarizes the reconstruction process from 7 years after the disaster. Also, Memoirs of the Witnesses", a collection of records that tells of the lives of Otsuchi's 621 victims of the tsunami and how they were affected by it, is also included in the exhibit.

#### **Remnants of Earthquake** Aketo Coastal Sea Wall

The sea wall destroyed by the tsunami is preserved as it was at the time of the disaster. In the remnants of the earthquake and surrounding affected area, local resident guides provide tsunami experience guide program.

#### facility, see the website here. Shinsai Densho (Disaster Awareness) 5) Others (that can be deemed to show the facts of the Network Council by the MLIT Home Page

Taro Sea Wall

A reconstruction memorial park built on

The tsunami stone monuments in this park, from the Great Meiji Sanriku Tsunami in 1896 and the Showa Sanriku Tsunami in 1933, impart upon us the threat and lessons

#### **Other Disaster Memorial Facilities**

- **10** Ofunato City Gymnasium Outdoor Clock (Ofunato)
- (1) Shiome (Ofunato)
- (Ofunato)
- (Ofunato)
- ① Cairn, Requiem Bell and Light (Kuji)
- 22 Fudai Mayor Wamura Kotoko Memorial (Fudai)
- ② Ota Nabe Seawall (Fudai)
- 4 Fudai Floodgate (Fudai)
- 13 Maita Pedestrian Bridge Remains (Noda)
- O Dokonjo Poplar (Ofunato Urahama Green) (Ofunato)
- 7 Tsunami Warning Tower (Ofunato)
- <sup>(2)</sup> Disaster Memorial [The Stairs that Saved Children's Lives] (Iwaizumi)
- 10 Disaster Memorial [Reopened Shipping Lanes Ensure Arrival of Emergency Supplies by Sea] (Miyako)
- 1 Disaster Memorial [The Road that Saved Children's Lives] (Kamaishi) in Disaster Memorial [Operation Comb: Reopening Emergency Relief Routes] (Kamaishi)
- ② Disaster Memorial [Opening a Shipping Lane to Ensure Emergency Assistance Supplies by Sea]
- [A Seawall Built with the Lessons Learned from the Tsunami (Kamaishi Port Seawall)] (Kamaishi)





Takata Matsubara Tsunami

**Reconstruction Memorial Park** 

lwate Tsunami Memorial Museum (Also known as the Iwate Tsunami Memorial)

The Iwate Tsunami Memorial Museum has been established on the grounds of the Takata Matsubara Tsunami Reconstruction Memorial Park,

This facility is dedicated to passing on the facts and lessons of the

Entry is free, and visitors can learn about the history of tsunami

earthquake disaster in prevention of such a future tragedy, as well as to

teaching visitors both abroad and throughout the country about the

disasters in Sanriku, as well as the facts and lessons of the Great East Japan

which is maintained by Rikuzentakata in Iwate.

Earthquake, through videos and exhibits.

16 Takata Matsubara

**National Memorial Facility** 

visitors in summer as a beach representative of lwate.

much damage that they are almost completely gone.

to recovery both domestically and internationally.

Remnants of Earthquake remaining in the Park

Here there once stood a nationally renowned place of scenic beauty

However, Rikuzentakata became one of the hardest hit disaster areas

After, the national government came together with the prefecture of

lwate, and city of Rikuzentakata, to proceed with the development of the

Takata Matsubara Tsunami Reconstruction Memorial Park as a symbol of

reconstruction, with the aim of mourning the victims of the Great East

Japan Earthquake, and display a strong will to put the country on the path

throughout Iwate due to the tsunami caused by the Great East Japan Earthquake, and the sandbanks and pines of Takata Matsubara suffered so

called Takata Matsubara, sprawling across a bow-shaped sandy beach from

the mouth of the Kesen River, to Hirota Bay. Along with being a popular tourist destination, the white sands and green pines saw many summer

reconstruction effort.





008 009

# Kamaishi **Around the City**



Learn the history of the town of iron, at the World Heritage "Hashino Iron Mining and Smelting Site".

Savor the fresh seafood at one of the world's three greatest fishing grounds, the port of Sanriku.

Enjoy Kamaishi, "the town of Iron, Fishery, and Rugby".

Kamaishi Kanko Bussan Association TEL: 0193-22-5835 http://kamaishi-kankou.sakura.ne.jp/



#### 2 Sea Plaza Kamaishi

Sanriku's new information center using the latest equipment. In addition to sales of local specialty products and restaurants, the building also houses the "Kamaishi Rugby Cafe". There you can learn the history of the Kamaishi rugby team, from their 7 consecutive wins at the All-Japan Rugby Football Championship until now.

Hours: 9:00 AM - 7:00 PM Closed on: First, Third, and Fifth Tuesdays of Each Month



#### 5 Town Port Omachi

Connected to AEON Town Kamaishi. Lively restaurants and shops are available! You can also relax at the wooden deck and grass plaza.

TEL 0193-22-3607 (KAMAISHI Community Development Co., Ltd.)



#### 6 Restaurant and Bar Hub Kamariba

The Kamariba Restaurant and Bar Hub was launched in January 2017 as a municipal land utilization project for the reconstruction of the restaurant area affected by the tsunami. Check out the website of Kamaishi City for more information!

Kamariba



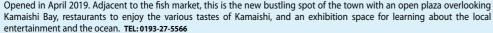
TEL 0193-31-3668

#### Miffy Cafe Kamaishi

The only permanent Miffy themed cafe in Japan. Featuring all sorts of Miffy goodness, the shop is designed to invite everyone into a picture book world. Visitors can also take a walk down Miffy Street, from Kamaishi Station down through Uogashi. TEL 0193-55-6707



## O Uogashi Nigiwaikan "Uogashi Terrace"





The plaza in front of the train station has the Fukko no Kane (Reconstruction Bell), the Monument of Iron, and a statue of Takato Oshima, who is said to be the father of modern steelmaking.



#### 😉 Sun Fish Kamaishi 4 Yakushi Park

Sunfish Kamaishi was born in place of the Kamaishi's best spot for cherry blossom Kyojo Market, a locale spanning a history viewing, Yakushi Park is located on high of over 45 years. The first floor is home to a market packed with local seasonal goods, along with a restaurant on the second Hours: 1F 7:00 AM - 4:00 PM / 2F 11:30 AM - 10:00 PM

ground, overlooking the city and Kamaishi Bay. Inside the park is a statue of goddess built to comfort the spirits of war victims and to wish for peace, and a monument for Matasuke Takahashi, who devoted himself to the development of modern steelmaking. The Cherry Blossom Festival is held here during the spring, when the cherry blossoms are in full bloom.



#### Oyafuko Street

A restaurant district in the area of 1 Omachi, well known among Kamaishi locals. Although the name of the street was originally written as 親不幸通り in Japanese, denoting "misfortune," it was changed to 親富幸通り which denotes "fortune" instead to bring about new life to the area. This was a kind of play on words, since both sets of characters are pronounced the same as "Oyafuku." TEL 0193-22-5835

maishi Tourism and Products Association

# Hashino Iron Mining and Smelting Site Information Center 14 UNESCO World Heritage Site: Hashino Iron Mining and Smelting Site In addition to the old waterways and ruins of the water mill, you can see the three oldest remaining Western-style blast furnaces in Japan, built under the technical supervision of Takato Oshima, the father of Japanese modern steelmaking. TEL 0193-54-5250 **Get to know Kamaishi** as "The City of Iron"

#### Michi no Fki 🔟 Kamaishi - Sennin Toge

This Michi no Eki (roadside rest area) is full of local specialties and souvenirs of Kamaishi. The most popular is a soft-served ice cream with a hint of a soy sauce flavor using the "Fujiyu Soy Sauce", a local product of Kamaishi.

TEL 0193-27-8530

#### Wyodo Shiryokan Museum

Exhibiting over 4,000 items, from articles used in everyday life, to photographs, officially designated cultural properties, and even a model of the Hashino Blast Furnace, which is known as a symbol of Kamaishi, the City of Iron, Featuring easy-to-understand explanations on people's lives, nature, culture, disasters,

and more. TEL 0193-22-2046

#### (L) Kamaishi Iron and Steel **History Museum**

This is a museum showcasing the industrial history of iron in Kamaishi and how it came to be the origin of modern Japanese steelmaking. You can see a full-scale reconstruction of the blast furnace from the World Heritage Hashino Iron Mining and Smelting Site, and a number of other valuable historical materials.

TEL 0193-24-2211

#### 1 Kamaishi Daikannon

A 48.5m tall, white Kannon (Bodhisattva) statue stands at the tip of Kamasaki. After climbing up a long flight of stairs, you can enjoy a panoramic view of the magnificent Pacific Ocean and the rias shorelines from the Gyoran Observatory (120m above sea level). It is also officially known as the "Lovers' Sacred Ground".

TEL 0193-24-2125

#### 🕒 Near Kamaishi Unosumai Memorial Stadium Unosumai Tomosu

In March 2019, the Kamaishi Inori no Park (Prayer's Park) was built as a memorial tribute to the victims of the Unosumai region from the Great East Japan Earthquake and Tsunami. Nearby, you can visit the Inochi wo Tsunagu Miraikan (Connecting Lives for the Future) Museum to learn about disaster prevention and the Unosato Koryukan (Exchange Center) for souvenir shopping, all within walking distance of the Unosumai train station. TEL0193-27-5666 (Office of Unosur



#### Inochi wo Tsunagu Miraikan

This is a facility where you can view detailed records of the tsunami that hit the region and also learn helpful prevention measures to prepare for a tsunami disaster. Free admission.

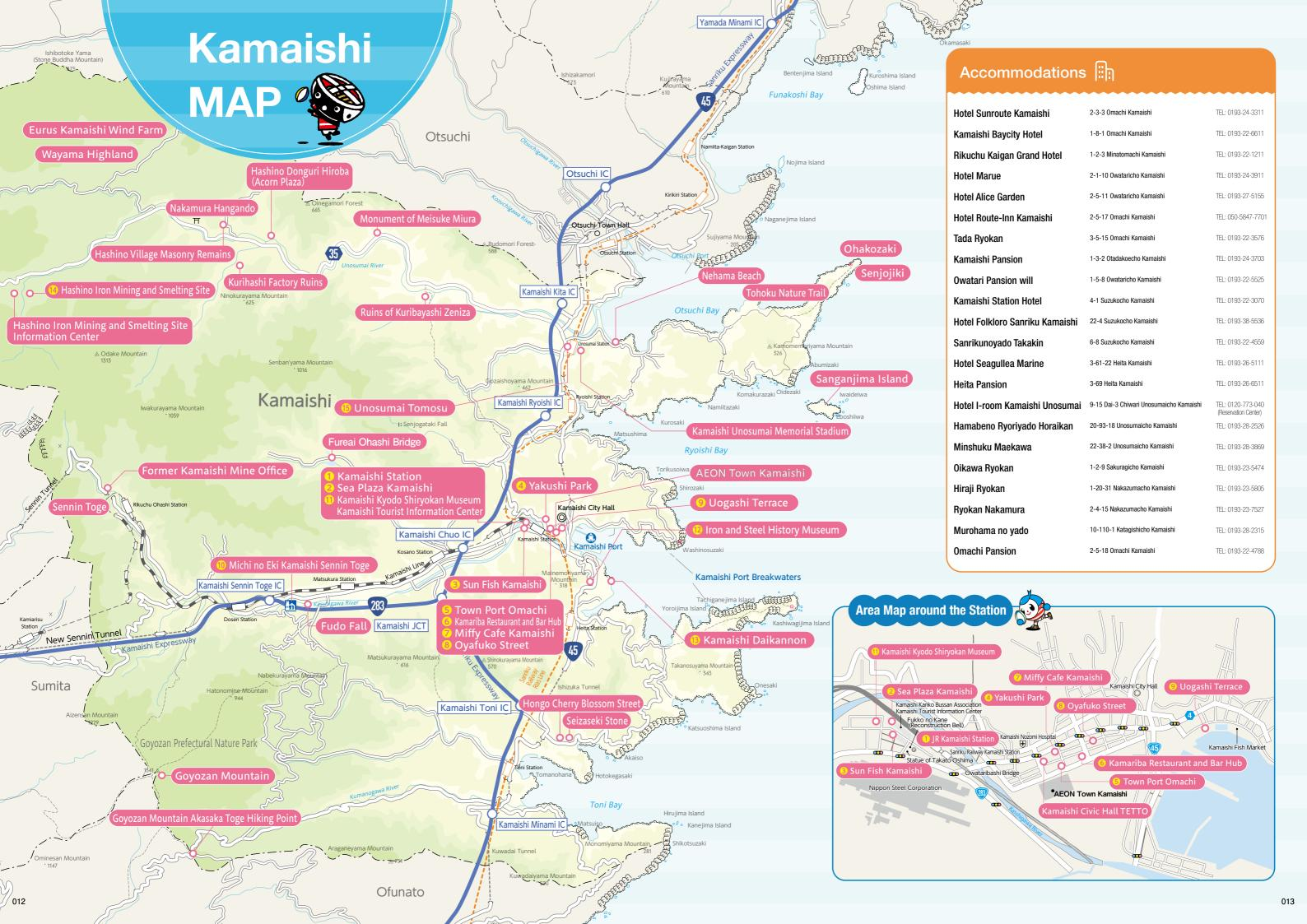


#### **Unosato Koryukan**

You can find a small fish shop operated by the local fishery co-op, a dining area for a guick meal, and souvenir shops.







**Central** Area

Morioka, formerly a castle town, is full of nostalgic charm, which makes walking around the city so much fun. You can also go for a nature walk or a scenic drive in Hachimantai to thoroughly enjoy the fresh greenery of spring or the colorful autumn leaves with a lot of unique hot spring (onsen) locations in the area, as well.

> Central Area



**3** Bank of Iwate Red Brick Building

Based on a design by Kingo Tatsuno and

the Manji Kasai architect office in 1911, the

building was originally built to use as a

head quarter for the Bank of Morioka.

Afterwards, it functioned as the Nakano-

hashi Branch of the Bank of Iwate up until

2012. **TEL 019-622-1236** 



#### 2 Koiwai Farm

This is Japan's largest integrated and privately-owned farm. You can sign up for the popular guided tour, "The Koiwai Farm Story", which will take you through some of the normally off-limits production sites and facilities that are designated as Nationally Important Cultural Properties. TEL 019-692-4321



This is an area full of great things to see, including Hiraizumi: the town with many World Heritage sites; Hanamaki: home of Kenji Miyazawa; and Tono: famous for where "The Legends of Tono (by Kunio Yanagita)" is based on. There are also a number of wonderful hot spring locations, including Hanamaki, Ichinoseki, and Nishiwaga.





6

Kitakami

0

#### **5** Tono Furusato Village

This facility replicates a traditional mountain village of Tono, including rice fields, water mills, and the Nanbu Magariya (L-shaped traditional farmhouses). In addition to a variety of hands-on workshops, you can interact with the Maburitto-shu, a local language for a group of people who preserve the culture and tradition of Tono. TEL 0198-64-2300



Coastal



#### 6 Kenji Miyazawa Memorial Museum & Kenji Miyazawa's Fairy Tale World

The memorial museum introduces the wonderful world of Kenji Miyazawa through his works and unique life experiences. The Fairy Tale World also successfully brings to life the many stories told by Kenji Miyazawa through vibrant and interactive attractions. It is considered one of the "88 Sacred Places For Fans of Japanese Animation to Visit (2020 Edition)".

TEL 0198-31-2319 (Kenji Miyazawa Memorial Museum) TEL 0198-31-2211 (Kenji Miyazawa Fairy Tale World)

**Tourist Attractions** of Iwate



#### Hiraniwa Plateau

Bask in a forest of 300,000 beautiful, white birch trees, the most in Japan. The forest shows its many colors through the four seasons, from the fresh greenery of spring to the splendid colors in autumn. The best time to see the autumn leaves is from mid-October to early November TEL 0194-72-2700 (Hiraniwa Sanso)



**Northern** 

Area

#### **3** Goshono Site

Wide-scale remains of the mid-Jomon Era settlement, which goes back roughly 4,500 years, were uncovered here. Current efforts are made to register the location as another World Heritage site under the "Jomon Culture and Archaeological Sites of Hokkaido and Northern Tohoku Region" category. TEL 0195-32-2652 (Goshono Jomon Museum)

A variety of ambers and fossils of dinosaurs were found

lacquareware production in Japan, is also known for its

things to check out in the area, including the still popular


legend of the Zashiki Warashi (spirits-like beings that are

Joboji Lacquareware. There are also other interesting

known to bring good fortune to the house it resides).

Sanriku region. Ninohe City, considered the best in

within the under ground and coastal cliffs of the Northern





(God Rock)" and the "Megami-iwa (Go

the beautiful leaves in autumn, wit time to see them. TEL 0195-23-3641

> The Sanriku coastal area is where you can see stunning scenic spots of the sea and mountain ranges within the Sanriku Geopark such as the Kitavamazaki Cliffs, the Ryusendo Cave, and the Jodogahama Beach.



#### The Blue Cave Sappa Boat Cruise

Explore a popular spot in Jodogahama, the "Blue Cave", on a Sappa Boat (small fishing boat). Within the cave walls, you can enjoy the fascinating emerald green waters and the mystical atmosphere that extends throughout the

TEL 0193-63-1327 (Jodogahama Marine House)



#### **1** Horaijima Island

A gourd-shaped island located in the middle of Otsuchi Bay. It is said to be the origin of the NHK TV puppet show "Hyokkori Hyotan Jima

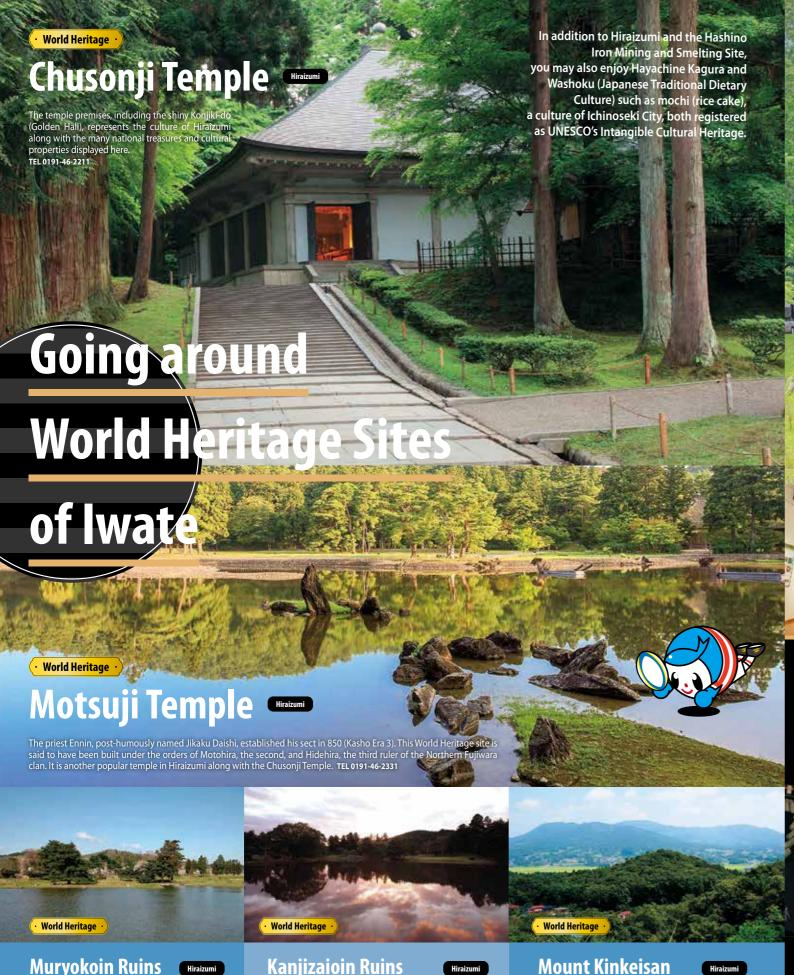
TEL 0193-42-5121

(Otsuchi Tourism Exchange Association)

#### Click here for online inquiries about tours in Iwate Prefecture!



Iwate Tourism Association https://iwatetabi.jp/



#### Kaniizaioin Ruins

wara clan, the temple was designed to imitate the Byodoin Temple in Kyoto. Currently, only the earthwork, foundation stone, and remains of the garden are left, which creates a hidden, peaceful

and sacred atmosphere.
TEL 0191-46-4012 [Hiraizumi Cultural Heritage Center]

Heian-era gardening book called "Sakuteiki"." While almost all features of its Jodo Garden (where Buddha and the bodhisattvas live) remains today, the ruins are currently maintained as a place for relaxation.

TEL 0191-46-4012 [Hiraizumi Cultural Heritage Center]

buried in this mountain to protect the area of Hiraizumi. Legend also says that Hidehira, third ruler of the Northern Fujiwara clan, managed to have this man-made mountain built overnight by making the TEL 0191-46-4012 [Hiraizumi Cultural Heritage Center]

#### Still got room to see more?

Approximately 35 minutes from the Kamaishi Unosumai Memorial Stadium!

World Heritage · Kamaishi **Hashino Iron Mining** and Smelting Site

Built under the supervision of Takato Oshima from the Morioka domain, this World Heritage site contains the remains of the oldest existing Western-style blast furnace in Japan. From the Bakumatsu (final years of the Edo period) to the Meiji era, this facility laid a foundation to developing the field of moden steelmaking during the Japanese Industrial Revolution. At this site, you can see the remains of the three blast furnaces used at

TEL 0193-22-8846 [Kamaishi City World Heritage Department]

Mining and Smelting Site. The bus operates round trip from the Kamaishi Station to the World Heritage site, via Unosumai Station. How about a guided tour with detailed explanations Operation dates between October – November 2020

October 3, 4, 10, 11, 17, 18, 24, 25, 31 November 1, 3, 7, 8, 14, 15, 21, 22, 23

Operation may be suspended due to bad weather, etc. Please inquire and make booking directly with the operating business. (Iwate Ryokosha **TEL 0193-31-1300**)

#### Hashino Iron Mining and Smelting Site AR Tourist Guide App

When you hold your smartphone up in front of the smelting site, you can watch a reenactment video at that time.

### Digital Guide of Hashino Iron Mining and Smelting Site

When you use the app at the site, you can listen to audio guides according to your geographic location. In addition, you can watch a reenacted 360-degrees panoramic video of the first installment of the smelting site.


Hashino Iron Mining and Smelting Site

#### **Hashino Iron Mining and Smelting Site Information Center**

There are visual explanations of the Hashino Iron Mining and Smelting Site at the center through videos and display panels. You can also pay for an Audio Guide Map (available in Japanese / English / Chinese / Korean) to help you navigate the site. Local guides are also available with a certain fee. Admission to the center itself is free., Closed during the winter season (December 9 to March 31) TEL 0193-54-5250

# Our proud UNESCO Intangible Cultural Heritage of Iwate





#### **UNESCO Intangible Cultural Heritage**

#### **Hayachine Kagura**

Kagura is a traditional performing arts of music and dance dedicated to Shinto gods with more than 500 years of history. Comprised of 40 or more dance programs based on two kagura types, the "Otsugunai" and the "Take", it is said to originate from the prayers of those who practice asceticism in the mountains.

#### Suneka of Yoshihama

The "Suneka" is a type of deity with a demon-like mask dressed in a straw cape that visits local neighborhoods on the evening of the Lunar New Year's Day (January 15). Upon entering homes, it disciplines the lazy and the crying child. This is a fairly common tradition of the Sanriku coast, and has a different name depending on

#### Washoku

- Mochi Culture of Ichinoseki -

In the Ichinoseki Region, where good sticky rice has been harvested since the old times, there is a custom of eating mochi (rice cake) for celebration or seasonal occasions. As part of "Washoku" registered under the UNESCO Intangible Cultural Heritage in 2013, it is llustrated as the "Rice Cake Culture of Ichinoseki







Japan's largest geopark that spreads across 16 municipalities and 3 prefectures in the Tohoku region, from Hachinohe City in Aomori Prefecture to Kesennuma City in Miyagi Prefecture. It is currently used as a field learning site for disaster prevention to convey the memories and lessons learned from the Great East Japan Earthquake and Tsunami, as well as learning 500 million years worth of the earth's evolution and changes on a global scale.



A long trail connecting the Pacific coasts of Hachinohe City in Aomori Prefecture and Soma City in Fukushima Prefecture. It was regarded as a symbol of reconstruction from the Great East Japan Earthquake and Tsunami. There are a number of great viewpoints of the dynamic ocean and mountain ranges, including the Sanriku Geopark and several scenic spots on the rias shoreline.

How to get your Trail Map The Michinoku Shiokaze (Sea Breeze) Trail offers unique Trail Maps for each section of the trail. You may obtain the map at several tourist facilities, by mail, or via online from the official website.

Where you can get your trail map in Iwate

Kitayamazaki Visitor Center, Jodogahama Visitor Center, Goishi Coast Information

#### How to Get your Map by Mail

Please mail a request letter to: Michinoku Shiokaze (Sea Breeze) Trail Natori Trail Center 5-300-31-1 Yuriage, Natori, Miyagi 981-1213 Japan Attn: Michinoku Sea Breeze Trail Mailing Office TEL 022-398-6181 FAX 022-398-6182 URL http://tohoku.env.go.jp/mct/





Enjoy he Stunning View

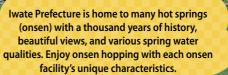
Going around the hot onsen spots

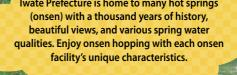
## Hanamaki Onsen Resort Hanamaki

Hanamaki City offers several hot spring facilities such as the Hanamaki Onsen Hotel, the Shidotaira Onsen Hotel, and the Namari Onsen Hotel. There are many ways to enjoy the resort, from a relaxing hotel experience to tojis (hot spring therapy) in a traditional atmosphere.

TEL 0198-29-4522 (Hanamaki Tourism Association)

Osawa Onsen Water quality: Simple alkaline (hypotonic alkaline) Relieves: Neuralgia, myalgia, stiff shoulders, chronic





# Kintaichi Onsen Resort Ninohe

This resort area is also known as the "Samurai no Yu (Samurais' Hot Springs)" as it was used as a toji (hot spring therapy) for the samurai warriors of the Morioka domain back then. This is also where the famous legend of Zashiki Warashi lives therefore many celebrities have visited this resort for a variety of reasons. TEL 0195-27-2540 (Ninohe Tourism Association Kintaichi Branch)

## Yuda Onsen Village Nishiwaga

In addition to the Yumoto Hot Springs where the Haiku legend Masaoka Shiki has stayed, the Yukawa Hot Springs is known for its 900 years of history, its rich volume of hot water, and the popular sand bath (where you are buried in the sand to sweat out all of

TEL 0197-81-1135 (Nishwaga Tourism Association)

### Ichinoseki Onsen Resort Ichinoseki

The road from central Ichinoseki to the Sukawa Plateau is lined with different kinds of hot spring resorts, such as the Sannoyama Hot Springs, Genbikei Hot Springs, and one that is called the "Hidden Hot Spring of the Gods", the Matsurube Hot Springs. TEL 0191-23-2350 (Ichinoseki Tourism Associat

#### **Amihari Onsen**

A famous hot spring location said to be 1300 years old. Located in the foothills of Mount Iwate overlook ing the Shizukuishi Basin, this area is teeming with mountain climbers in summer and skiers in winter. TEL 019-693-2211 (Kyukamura Iwate Amihari Onsen)

#### Matsukawa Onsen Hachimantai

The primeval forests along the Matsukawa Valley are dotted with hot spring inns with water direct from the source. The scent of sulfur shrouding the area creates the mood of a secluded hot spring.

TEL 0195-78-3500 (Hachimantai Tourism Association

#### Tsunagi Onsen

This is a historically deep hot spring location in Morioka, lined with onsen resorts facing Lake Gosho. Its

making it gentle on the skin. TEL 019-689-2109 (Tsunagi Onsen Tourism Association)

#### Try It Out!

### The Best Way to Bathe at Hot Springs (Onsen)



Before entering the bath, wash yourself off with the hot spring water to acclimatize your body to the heat and to wash away any dirt.



Do not rub your skin when bathing in a hot spring with irritating components.



For acidic or sulfur springs, rinse yourself with hot water from the faucet once you are



#### **Ofunato Onsen**



A spacious inn overlooking Ofunato Bay. Enjoy large public baths that offers views of the Pacific Ocean and seafood carefully selected by the fisherman owner. TEL 0192-26-1717

## **Hotel Ragaso**



A tourist hotel located in the village of Tanohata, famous for Cape Kitayamazaki. Take in views of fishing fires on the Pacific Ocean and the rising sun from behind the glass walls of the open-air baths. TEL 0194-33-2611

#### Eboshi-Sou



An inn offering views of the Pacific Ocean from all guest rooms. Part of its appeal is its location overlooking the coastline of Noda, which is famous for the Eboshi rock formation.

TEL 0194-78-2225

#### Oshuku Hot Spring Shizukuishi



Open for more than 450 years, this hot spring resort boasts large amounts of water. There are also many sightseeing spots in the area, such as the Koiwai

TEL 019-695-2209 (Oshuku Hot Spring Tourism Association)

#### Shin-Appi Onsen



Bathers come from all over to seek the highly salty water of this hot spring, which contains twice the salt content of sea water and is rare even in Japan. TEL 0195-72-2110

# Dining in Iwate

A high quality of local cuisine awaits you in Iwate such as the fresh seafood from Sanriku, one of the top three fishing grounds in the world, to the brand-name meat bursting with umami flavor.

## Iwate Shorthorn Beef

lwate boasts the highest production of Japanese shorthorn beef. Its meaty and chewy texture of a healthy lean meat gives you a more flavorful and tastier experience the more you chew on it.



Iwate beef comes from cattle born and raised in Iwate, an area that is rich in nature and is known for its tradition of beef cattle production. This beef is characterized by its marbled texture and boasts an exquisite balance between umami flavor and sweet-tasting fat. Once you try it, you won't be able to stop.









Caught off the coasts of Sanriku, this fatty Pacific Saury is juicy and richly flavored.

#### Sea Pineapple

Wild sea pineapple fishing through "Nanbu diving" is famous here. A sashimi dish of this local favorite makes it a perfect accom-

Characteristic for its large, plump adductor muscles, these scallops feature a sophisticated sweetness that melts in your mouth



#### **Iwate Junjyomai Rice** Konjiki no Kaze, the finest variety of rice from

Iwate Prefecture, is characterized by its fluffy texture and rich sweetness. Enjoy also the whiteness, soft texture, and mild sweetness of freshly cooked Ginga no Shizuku rice.





Konjiki no Kaze

Ginga no Shizuku



**Three Great Noodles** of Morioka Morioka

The "Three Great Noodles of Morioka" have been established as a part of Morioka culture and have become the soul food of the city. Wanko soba, where people compete to see how many of the bite-sized soba bowls (wanko) they can eat; Morioka Reimen, made with beef bone soup and delightfully spicy seasoning; and Morioka Jajamen, mixed with plenty of nikumiso (ground meat, ginger, and other ingredients sauteed together and stewed in miso).



#### **Matsutake Mushrooms**

Blessed with abundant forests, Iwate is famous for producing the finest matsutake in terms of flavor, fragrance, and



#### Iwate Kuzumaki Wine Kuzumaki

A winery encompassed by the beautiful wilderness of the Hiraniwa Highlands. Wine made from crimson glory vine is popular. Winery tours and tastings are

TEL 0195-66-3111



#### Shiwa Home-Grown, Home-Brewed Wine

Grapes grown in the fields of Shiwa, a town famous for its fruit, are then brewed in town. Enjoy tastings and a tour of the

TEL 019-676-5301 (Shiwa Fruits Park)



Morfokalajamen

#### **Edel Wein**

**Wood-Grown Shiitake Mushrooms** 

Iwate Prefecture boasts the top production in the nation

for fresh and dried shiitake mushrooms. Enjoy the thick tex-

ture, rich flavor, and fragrance.

years in Ohasama, Hanamaki, an area blessed with an ideal climate for growing grapes. Winery tours and tastings are

TEL 0198-48-3200 (Wine Chateau Ohasama)



Morioka Reimen

#### Apples

The cool climate with big differences in temperature makes the area suitable for apple growing, and high quality apples such as the Esashi Apple from the city of Oshu are produced all over the prefecture.



A winery with a history of more than 50



Yui no Ka is a sake rice developed for making daiginjo (top quality) sake that aims to be the best in Japan. It is purchased by several breweries within the prefecture and sold in limited quantities. Its full-bodied, sophisticated flavor spreads throughout the mouth.



#### **Mochi Dining**

In the Ichinoseki region, where mochi culture has taken root, there are said to be over 300 ways to eat mochi, starting with traditional mochi cuisine such as red bean paste, sesame, mashed edamame, natto, and marsh shrimp.



#### Hittsumi

A dish in which flour and water are kneaded together into a dough then hand-torn, later simmered in soy sauce with chicken, root vegetables, and mushrooms. This local Iwate food warms the body and the spirit.



#### Mamebu Soup

Local cuisine from the town of Yamagata in the city of Kuji that suddenly became famous when it was featured in a serial TV show. Mamebu, dumplings made with walnut and black sugar, are eaten after simmered in soy sauce with vegetables.

## Traditional Crafts of Iwate

#### **❖** Nanbu Ironware



Nanbu Ironware is made mainly with pig iron. With their characteristic simple yet strong craftwork, they're also known for their rustic and profound charm. The works feature a lacquered finish that prevents rust, and unique designs that subtly take advantage of the iron material, making for ironware that certainly stands out.

History & Development



Nanbu Ironware is produced throughout the cities of Morioka, and Oshu. Morioka ironware products are said to have been first produced during the early 17th century, when a lord of the Nanbu Clan invited a master artisan from Kyoto to Morioka, and requested that he make kettles for tea. Oshu ironware products are considered to have made their beginnings in armor-crafting and other trades, toward the end of the Heian period, when Fujiwara no Kiyohira invited ironworkers from the Omi Province. In recent years, the products have become popular even overseas, and were exhibited at the Expo 2010 in Shanghai.

#### Hidehira Lacquerware



Hidehira Lacquerware is formed from tochinoki, keyaki, and other lacquered wood materials. Featuring uniquely gilded cloud-shaped patterns, Hidehira Lacquer-ware carries on a traditional technique passed down since ancient times that provides for resplendent expression. After applying an undercoat, second coat, and finishing coat to these lacquered wood products, cloud-shaped patterns and other figures are decorated with goldleaf, bringing the whole process to a beautiful finish.

History & Development



Hidehira Lacquerware flourished around Hiraizumi, and the craft's origins can be found with the Oshu Fujiwara Clan, who were responsible for the construction of the World Heritage Chusonji Konjikido (Golden Hall), among other Buddhist-based art. After the fall of Fujiwara in late Edo period, it is believed that production areas spread around the Koromo River nearby Hiraizumi, and continued on into Showa. In recent years, simple everyday lacquer-ware, as well as cute accessories continue to be made using the gilding and lacquering techniques.

#### ❖ Iwayado Chests



Iwayado Chests are made from kiri, keyaki, and other high quality materials. Featuring beautiful wood grain unique to natural solid wood, magnificent and dazzling hand-refined metal fittings, and thickly coated lacquer. The use of unique metal fittings and lacquer work provides for a brilliance that will grow deeper as the years go by.

History & Development



This craft is said to have begun during the late 18th century, when the lord of lwayado Castle, Muramasa lwaki started encouraging the development of woodworking industries. Since then, cheap mass-produced products came into circulation along with post-war lifestyle changes, and production volumes peaked in 1997 among continued stagnation, but order volumes have gradually increased over recent years along with the production of small everyday accessories that make use of the chest-crafting techniques.

#### Joboji Lacquerware



Featuring a less polished finish in plain monochrome crimson, black, or tame (yellowish brown), bringing out the warmest textures and deepest glossing. Simple and easy-to-use designs that are perfect for everyday use.

History & Development



It is said that the birth of Joboji Lacquer was at the Tendaiji Temple, a place with over 1,200 years of history in Joboji, Ninohe, where monks worked on producing their own utensils. During the Edo period, it quickly became an important product within the territory, so much so that it was actively exported to other provinces. The craft went out of fashion afterward, but has been placed in the limelight again in recent years as it regains popularity. Joboji, Ninohe is the country's leading producer of raw lacquer, accounting for approximately 70% of domestic production. Of course, the continued handing down of lacquering techniques is also considered an important toxic.

# A STATE OF THE STA

# うヷビー県 **\^屮**

# **Running Passes in Iwate**

Running Pass at the RWC 2019 Venue

Running Pass at the RWC 2019 Official Camp

**Running Pass Surrounded by Forest and Sea** 

#### The Charms of Iwate as a Sports Camp

Iwate, in the Tohoku region of Japan, connects to Tokyo in just 2 hours and 10 minutes via shinkansen (bullet train). See the area's magnificent nature and seasonal beauty, have a taste of the seasons nurtured by the rich land and sea of Sanriku, and be welcomed by locals brimming with a hospitable spirit. For tomorrow's victory, have your sports camp in Iwate, the Prefecture of Rugby.

#### Kamaishi Unosumai Memorial Stadium [Kamaishi]









#### **Home of the RWC 2019 Japan Games**

Meeting the strict standards of the Rugby World Cup, the field enables high player performance with AirFibr, a hybrid turf also used at professional rugby league stadiums in France.

Enjoy rugby surrounded by the sea and forest, on a world thrilling field of dreams.

Iwagin Stadium [Morioka]

RWC 2019 Japan Games Official Camp Venue [Team Namibia]



Kitakami Sports Park [Kitakami]

RWC 2019 Japan Games Official Camp Venue [Team Uruguay]



Miyako Sports Park [Miyako]

RWC 2019 Japan Games Official Camp Venue [Team Namibia, Team Fiji]



For inquiries regarding sports training in Iwate, matches, and sports-related events:



#### **Iwate Sports Commission**

(Sports Promotion Section, Culture and Sports Department, Iwate Prefecture TEL: 019-629-6495 FAX: 019-629-6791



124